



Short communication: Cosmogenic noble gas depletion in soils by wildfire heating

Greg Balco^{1,2}, Alan Hidy¹, William T. Struble³, and Joshua J. Roering⁴

¹Lawrence Livermore National Laboratory, PO Box 808, Livermore CA 94551 USA
 ²Berkeley Geochronology Center, 2455 Ridge Road, Berkeley CA 94709 USA
 ³Department of Geosciences, University of Arizona, Tucson AZ 85721 USA
 ⁴Department of Earth Sciences, University of Oregon, Eugene OR 97403 USA

Correspondence: Greg Balco (balco1@llnl.gov)

Abstract.

Measurements of cosmic-ray-produced beryllium-10, neon-21, and helium-3 in quartz in a soil profile from a forested landscape in the Oregon Coast Ranges show that the cosmogenic noble gases ²¹Ne and ³He are depleted relative to ¹⁰Be in the shallow subsurface. As the noble gases are mobile in mineral grains by thermally activated diffusion and ¹⁰Be

5 is not, this is most likely the result of surface heating by wildfires and subsequent mixing of partially degassed quartz downward into the soil. Cosmogenic noble gas depletion by wildfire heating of soils is a potential means of estimating wildfire intensity and/or frequency over pre-observational time scales.

1 Cosmogenic radionucllides and noble gases

Interactions of high-energy cosmic rays with surface rocks and minerals generate a variety of trace nuclides that are not produced by any other natural process. Because the cosmic-ray flux is rapidly attenuated with depth below the Earth's surface, these cosmic-ray-produced nuclides are a signature of surface exposure. Measurements of their concentrations are commonly used to measure the times, rates, and durations of geologic processes that act to form and degrade the Earth's surface, most commonly by "surface exposure dating" of surfaces or landforms created by processes such as glacier and ice sheet advance and retreat, river erosion, or fault movement (Dunai, 2010).

- ¹⁵ Commonly measured cosmic-ray-produced nuclides include both radionuclides (e.g., beryllium-10, aluminum-26) and stable noble gases (neon-21, helium-3). Although these are produced by similar nuclear reactions, their behavior after production is very different. ¹⁰Be and ²⁶Al produced from Si and O in quartz (SiO₂) are tightly bound in the mineral lattice and can only be extracted by complete dissolution of the mineral. ²¹Ne and ³He, on the other hand, are produced by the same processes in the same mineral, but are mobile within the mineral lattice and can be lost by thermally activated
- 20 diffusion (Brook and Kurz, 1993; Shuster and Farley, 2005; Tremblay et al., 2014). Because of this behaviour, noble gases (He, Ne, Ar) produced not from cosmic rays but from decay of naturally occurring U, Th, and K in many common minerals are often used to reconstruct the thermal history of rocks and minerals in the subsurface (Reiners et al., 2005). Likewise, the comparison of immobile and diffusively mobile cosmic-ray-produced nuclides can reveal aspects of the





thermal history that samples have experienced during surface and near-surface exposure. This idea has been applied for paleoclimate reconstruction (Tremblay et al., 2014, 2019; Gribenski et al., 2022), and in this paper we show another potential application in estimating wildfire frequency and/or intensity over timescales longer than the observational record. Although it is already well known that rock surface heating by natural or human-caused fire results in loss of radiogenic

5 He and Ar (Gillespie et al., 1989; Mitchell and Reiners, 2003; Reiners et al., 2007), this has most commonly been viewed as a "bug" that is a potential source of error in noble gas geochronology and thermochronology. We show that applying the same idea to cosmogenic noble gases is potentially a "feature" that could be used for understanding long-term wildfire regimes.

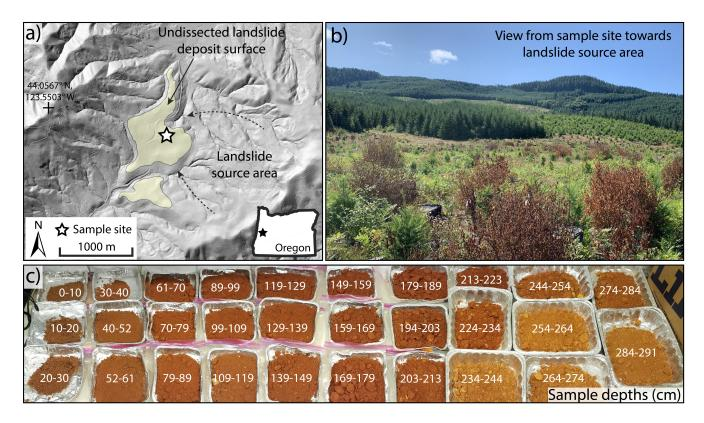


Figure 1. Cougar Pass sample site. (a) LIDAR hillshade of Cougar Pass landslide. The yellow shaded region is the undissected surface of the landslide deposit, and the star indicates the sample location. (b) View of landslide source area looking southeast from sample site. (c) Samples from soil profile, labeled with depth in cm.

2 Soil profile at Cougar Pass, Oregon, USA

10 We collected cosmogenic ¹⁰Be, ²¹Ne, and ³He data from a site at Cougar Pass (44.053°N, 123.531°W, 250 m elevation) in the Oregon Coast Range (Fig. 1). The heavily forested, soil-mantled landscape of the Oregon Coast Range is





underlain by the Tyee Formation, a relatively undeformed Eocene turbidite sandstone (Heller and Dickinson, 1985). Important landscape-forming processes in the region include bioturbation via tree rooting and turnover of the closed canopy, coniferous forest which roughens the land surface and contributes to the conversion of bedrock to soil (Roering et al., 2010), as well as extensive mass wasting by shallow and deep-seated landslides, which generate low-relief, bench-like

- 5 terrain (Roering et al., 2005). The Cougar Pass site is located atop an ancient landslide deposit identified by Baldwin and Howell (1949) as a point of drainage capture that now separates streams draining to the Pacific Ocean and the Willamette Valley. Our soil profile is in the interior of the landslide deposit, which has a broad, flat surface that displays a deep, highly weathered soil. Soil development, as well as comparisons to roughness-dated landslides in the region, indicate that the site has been stable with minimal surface erosion for > 200 ka (LaHusen et al., 2020). Paleoenvironmental
- 10 archives indicate that regional forest composition has varied significantly on glacial-interglacial time scales between an subalpine, open parkland-dominated forest during glacial periods and a closed-canopy Douglas Fir forest, as is present now, during interglacials (Worona and Whitlock, 1995). Wildfire has been common in the region throughout shifts in forest composition, although modulated by regional climate variations associated with sea-surface temperatures and seasonal moisture availability via winter storm tracks and summer subtropical high pressure (Long et al., 2018).

15 3 Cosmogenic-nuclide depth profiles at Cougar Pass

We obtained soil samples at 10-cm depth increments by excavation and auger sampling at the Cougar Pass site, and measured concentrations of cosmogenic ¹⁰Be, ²¹Ne, and ³He in 0.25-0.5 mm diameter quartz grains extracted from these samples (see the Supplementary Methods). All three of these nuclides have similar production systematics, being dominantly produced by fast neutron spallation on Si and O (¹⁰Be and ³He) or Si only (²¹Ne). Thus, although their absolute

- 20 production rates in quartz differ (the production ratio of ²¹Ne to ¹⁰Be is 4.05, and that of ³He to ²¹Ne is approximately 7), the exponential decrease in the production rate with depth characteristic of spallogenic production is the same. However, their behavior during heating is very different. ¹⁰Be is not diffusively mobile and is retained during heating. ²¹Ne is not mobile at ambient surface temperatures, but is lost from quartz grains over geologic timescales at temperatures above approximately 90° C, and over timescales of minutes to hours at 300-400° C. ³He is more diffusively mobile than ²¹Ne.
- 25 Cosmogenic ³He is continually lost by diffusion even at ambient Earth surface temperatures, and lost within minutes to hours at temperatures above ~150-200°C (Shuster and Farley, 2005; Tremblay et al., 2014).

¹⁰Be concentrations in the soil profile (Fig. 2) show a well-mixed layer with nearly constant ¹⁰Be concentration between the surface and 170 cm depth. Surface layers with well-mixed cosmogenic-nuclide concentrations are characteristic of vegetated landscapes subject to vertical soil mixing by rooting, tree throw, and similar processes (e.g., Perg et al., 2001;

³⁰ Rovey and Balco, 2015). This example is unusually deep and unusually homogeneous, although deep mixing is expected from studies of root depth in the Oregon Coast Range (e.g., Roering et al., 2010). An approximate estimate of the exposure age of the surface derived from the mean ¹⁰Be concentration (8.5×10^5 atoms g⁻¹) and mean production rate (2.2 atoms g⁻¹ yr⁻¹) in the mixed layer is 425 ka, although this is likely not a precise age estimate because it





10

assumes zero surface erosion (which could result in an underestimate of the age) and zero inherited ¹⁰Be (which could result in an overestimate). As ²¹Ne and ³He have the same production systematics as ¹⁰Be, we would expect ²¹Ne and ³He concentrations to show a similar mixed-layer profile. However, we do not observe this. Instead, ²¹Ne and ³He concentrations are lowest at the surface and increase with depth through the mixed layer.

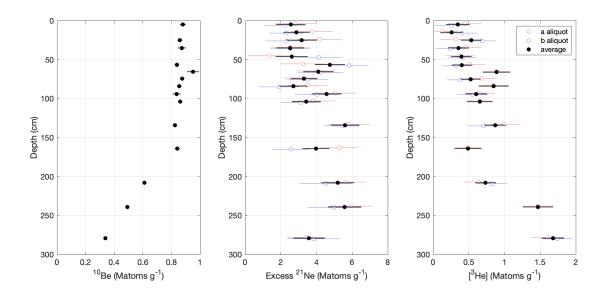


Figure 2. ¹⁰Be, ²¹Ne, and ³He concentrations in the Cougar Pass soil profile. Data points marked 'average' are the error-weighted mean of measurements from multiple aliquots (see Supplementary Table S1).

5 4 Near-surface depletion of cosmogenic noble gases

Because we have measured ¹⁰Be, ³He, and ²¹Ne in the same quartz samples and these nuclides have the same production systematics, the differences in their depth profiles that we observe are impossible in a geochemically closed system. Thus, quartz in the soil profile is not a closed system. The facts that (i) both ²¹Ne and ³He are increasingly depleted relative to ¹⁰Be with proximity to the surface, and (ii) ³He, which is more diffusively mobile than ²¹Ne, is more depleted than ²¹Ne, indicate that the most likely explanation for open-system behavior is ²¹Ne and ³He loss by surface heating. As

the site has a known history of wildfire, it is nearly certain that ²¹Ne and ³He depletion is the result of wildfire heating. The depth of ²¹Ne and ³He depletion far exceeds the depth of expected wildfire heating to temperatures needed to degas Ne from quartz. Wildfire heating calculations (e.g., Richter et al., 2022) typically predict temperatures up to 600°

C at the soil surface, decreasing approximately exponentially with depth with an attenuation length of 5-10 cm. Significant ²¹Ne loss is only expected to occur within the uppermost ~10 cm of the soil. Therefore, ²¹Ne and ³He depletion to more than 2 m depth requires that guartz is being degassed at the surface and then mixed down into the soil profile. This is





not surprising, because well-mixed ¹⁰Be concentrations show that vertical mixing is fast relative to nuclide production. However, it means that ²¹Ne and ³He concentrations in the soil retain a record of more than just the most recent heating event. This is an important contrast with observations of noble gas depletion by fire in rock surfaces (Gillespie et al., 1989; Mitchell and Reiners, 2003), because in the absence of subsurface mixing, noble gas depletion is confined to a thin surface layer and a single heating event could destroy any evidence of previous heating events. Deep vertical mixing

5

allows the soil to retain a memory of many heating events rather than just one. Finally, the observation that noble-gas-depleted quartz is not fully mixed to the bottom of the mixed layer identified from ¹⁰Be concentrations requires that the system is not in steady state. If both mixing and heating had been steady and continuous since the formation of the soil, all nuclides would be equally homogenized within the mixed layer. They are

10 not, so heating intensity must have increased at some time after soil formation. We highlight this effect with a simplified model of ¹⁰Be and ²¹Ne accumulation and loss in a mixed soil (we omit ³He because ³He is continuously diffusively lost at ambient temperature even without fire heating, so a more complex model with additional paleoclimate assumptions is required).

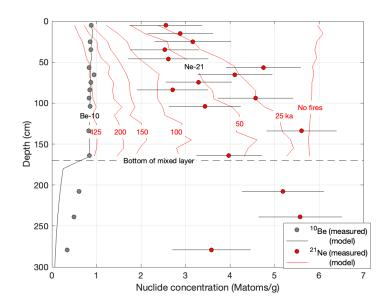


Figure 3. Simplified model simulation for ¹⁰Be and ²¹Ne accumulation and loss in a mixed soil. Exposure time and mixing rate are chosen to match measured ¹⁰Be concentrations in the mixed layer (although not below the mixed layer; see text). Model ²¹Ne concentrations in the mixed layer are calculated for the same exposure time and mixing rate, but different onset times (given for each line in ka) for the simulated fire regime. For example, the line marked '50 ka' is the result of a simulation in which the fire regime starts 50,000 years before present.





The model simulation, which is described in the Supplementary Methods and the results of which are shown in Figure 3, considers a large number of soil particles that describe random walks through a 170-cm mixed layer, and computes ¹⁰Be production as a function of depth for each step in the random walk. A model duration of 420 ka (see above) and random walk distance of 0 +/- 10 cm in each 250-year time step replicates ¹⁰Be concentrations in the mixed layer. The

- 5 model underestimates ¹⁰Be concentrations below the mixed layer, which indicates that the assumption that vertical mixing stops abruptly at 170 cm is oversimplified, but this does not affect the behavior within the mixed layer that the model is intended to simulate. We similarly compute ²¹Ne production in the same particles, but also assume that during each time step there is one wildfire with a 1-hour duration, a surface temperature of 450 °C, and an exponential attenuation depth of 6 cm (this is a characteristic scenario from Richter et al., 2022). Each quartz grain loses ²¹Ne as a single Arrhenius
- 10 diffusion domain (Fechtig and Kalbitzer, 1966; Shuster and Farley, 2005). It is also necessary to assume a background concentration of ²¹Ne, which has not been measured for the soil protolith, so is chosen to yield an approximate fit to the data. This scenario is roughly based on late Pleistocene fire frequency as reconstructed by Long et al. (2018), but it is not unique: the same diffusive loss can be achieved by many combinations of fire frequency, fire duration, and/or temperature profile.
- To highlight the effect of transient changes in fire regime, we simulate a change in fire intensity by imposing the fire regime partway through the simulation. As shown in Figure 3, if there are no fires ever, ²¹Ne concentrations are high and well-mixed. If wildfire heating occurs throughout the entire exposure history of the soil, concentrations are low and well-mixed. The observed gradient in ²¹Ne concentration requires a transient scenario in which the fire regime has recently intensified for a time that is too short to permit complete mixing of quartz degassed at the surface down into the soil. This
- 20 is broadly consistent with the hypothesis developed from paleoenvironmental data that during glacial periods, a parklandmeadow dominated forest generated low-intensity fires, but during interglacial periods a closed-canopy Douglas fir forest generates similarly frequent but higher-intensity fires (Long et al., 2018). Thus, although diffusive processes are inherently information-destroying and therefore transient scenarios that explain the data are unlikely to be unique, a simple modeldata comparison shows that cosmogenic noble gas depletion within a deep soil profile can contain information about past
- 25 changes in fire regime.

5 Useful applications

Observations of cosmogenic noble gas depletion in soils may have several useful applications in studying wildfire. First, prehistoric wildfire frequency/intensity reconstructions are typically based on charcoal counts in sedimentary deposits (Marlon et al., 2012). This provides an effective reconstruction of fire frequency, but reconstructing fire intensity is indirect and more difficult. Cosmogenic noble gas depletion is complementary to this approach in that, in general, it is unlikely to record individual events, but records a combination of aggregate frequency and intensity. If frequency is known from other data, in principle intensity could be inferred. It is also complementary to lake-sediment-based records in that it provides site-specific rather than areally-averaged information.





Second, an empirical measure of the long-term average temperature/depth history that has actually been experienced in past wildfires may be useful for buried infrastructure design and protection. Although vertical mixing may complicate this in forested landscapes, many environments (e.g., grasslands) do not experience deep vertical mixing.

Third, cosmogenic noble gas depletion is a potential means of evaluating whether recent wildfires are more intense than fires that took place in a pre-management regime. The depth profile of cosmogenic noble gases should reflect a mean fire intensity integrated over many past fires. If a fire is significantly more intense than past fires, ³He and ²¹Ne may be systematically more depleted in the shallow subsurface in areas affected by the recent fire than in adjacent areas that were not affected but share the same long-term fire regime.

This approach also has some application challenges. First, there are several technical challenges, including the difficulty of measuring cosmogenic ²¹Ne at low concentrations in the presence of commonly large inherited or background inventories, as well as the fact that He and Ne diffusion kinetics are variable in quartz from different sources (Tremblay et al., 2014) and may require lithology-specific characterization. Second, as noted above, the fact that diffusion and mixing are inherently information-destroying processes means that it is unlikely that a unique history of millennial-scale changes in fire regime could be reconstructed from a ²¹Ne or ³He depth profile. On the other hand, this does not affect its potential

15 utility in hypothesis-testing: in many cases these data could be clearly consistent or inconsistent with hypotheses about changes in fire regime developed from other paleoenvironmental information.

Code and data availability. All measurements described in the paper, as well as MATLAB code implementing the simplified model simulation, are included in the supplementary data.

Author contributions. Struble and Roering were primarily responsible for fieldwork and sample collection and preparation. Hidy and
 Balco were primarily responsible for cosmogenic-nuclide measurements. Balco prepared the manuscript with contributions from all authors.

Competing interests. Balco is an editor of Geochronology.

Acknowledgements. The authors thank Jerod Aguilar, Annette Patton, and Alianora Walker for help with sample collection and preparation, and Dave Cramsey and Roseburg Forest Products for facilitating site access. This work was supported in part by the Ann and Gordon Getty Foundation. Prepared in part by LLNL under Contract DE-AC52-07NA27344; this is LLNL-JRNL-852163-DRAFT.





References

 Baldwin, E. M. and Howell, P. W.: The Long Tom, a former tributary of the Siuslaw River, Northwest Science, 23, 112–124, 1949.
 Brook, E. J. and Kurz, M. D.: Surface-exposure chronology using in situ cosmogenic ³He in Antarctic quartz sandstone boulders, Quaternary Research, 39, 1–10, 1993.

Dunai, T. J.: Cosmogenic nuclides: principles, concepts and applications in the Earth surface sciences, Cambridge University Press, 2010.

10 Fechtig, H. and Kalbitzer, S.: The diffusion of argon in potassium-bearing solids, in: Potassium argon dating, edited by Schaeffer, O. and Zähringer, J., pp. 68–107, Springer, 1966.

Gillespie, A. R., Budinger Jr, F. E., and Abbott, E. A.: Verification of prehistoric campfires by ⁴⁰Ar/³⁹Ar analysis of fire-baked stones, Journal of Archaeological Science, 16, 271–291, 1989.

Gribenski, N., Tremblay, M. M., Valla, P. G., Balco, G., Guralnik, B., and Shuster, D. L.: Cosmogenic ³He paleothermometry on post-

15 LGM glacial bedrock within the central European Alps, Geochronology, 4, 641–663, 2022.

Heller, P. and Dickinson, W.: Submarine ramp facies model for delta-fed, sand-rich turbidite systems, AAPG Bulletin, 69, 960–976, 1985.

LaHusen, S. R., Duvall, A. R., Booth, A. M., Grant, A., Mishkin, B. A., Montgomery, D. R., Struble, W., Roering, J. J., and Wartman, J.: Rainfall triggers more deep-seated landslides than Cascadia earthquakes in the Oregon Coast Range, USA, Science Advances, 6,

20 eaba6790, 2020.

35

- Long, C. J., Power, M. J., and Grigg, L. D.: A 35,000 yr fire history from the Oregon Coast Range, USA, in: From Saline to Freshwater: The Diversity of Western Lakes in Space and Time: Geological Society of America Special Paper 536, edited by Starratt, S. and Rosen, M., Geological Society of America, 2018.
- Marlon, J. R., Bartlein, P. J., Gavin, D. G., Long, C. J., Anderson, R. S., Briles, C. E., Brown, K. J., Colombaroli, D., Hallett, D. J.,
 Power, M. J., et al.: Long-term perspective on wildfires in the western USA, Proceedings of the National Academy of Sciences, 109, E535–E543, 2012.
 - Mitchell, S. G. and Reiners, P. W.: Influence of wildfires on apatite and zircon (U-Th)/He ages, Geology, 31, 1025–1028, 2003.
 - Perg, L., Anderson, R., and Finkel, R.: Use of a new ¹⁰Be and ²⁶Al inventory method to date marine terraces, Santa Cruz, California, USA, Geology, 29, 879–882, 2001.
- 30 Reiners, P., Thomson, S., McPhillips, D., Donelick, R., and Roering, J.: Wildfire thermochronology and the fate and transport of apatite in hillslope and fluvial environments, Journal of Geophysical Research: Earth Surface, 112, 2007.

Reiners, P. W., Ehlers, T. A., and Zeitler, P. K.: Past, present, and future of thermochronology, Reviews in Mineralogy and Geochemistry, 58, 1–18, 2005.

Roering, J. J., Kirchner, J. W., and Dietrich, W. E.: Characterizing structural and lithologic controls on deep-seated landsliding: Implications for topographic relief and landscape evolution in the Oregon Coast Range, USA, Geological Society of America Bulletin, 117, 654–668, 2005.

Roering, J. J., Marshall, J., Booth, A. M., Mort, M., and Jin, Q.: Evidence for biotic controls on topography and soil production, Earth and Planetary Science Letters, 298, 183–190, 2010.

Richter, E. G., Fischer, E. C., Metz, A., and Wham, B. P.: Simulation of heat transfer through soil for the investigation of wildfire impacts on buried pipelines, Fire Technology, 58, 1889–1915, 2022.



5



Rovey, Charles W, I. and Balco, G.: Paleoclimatic interpretations of buried paleosols within the pre-Illinoian till sequence in northern Missouri, USA, Palaeogeography, Palaeoclimatology, Palaeoecology, 417, 44–56, 2015.

Shuster, D. L. and Farley, K. A.: Diffusion kinetics of proton-induced ²¹Ne, ³He, and ⁴He in quartz, Geochimica et Cosmochimica Acta, 69, 2349–2359, 2005.

Tremblay, M. M., Shuster, D. L., and Balco, G.: Diffusion kinetics of ³He and ²¹Ne in quartz and implications for cosmogenic noble gas paleothermometry, Geochimica et Cosmochimica Acta, 142, 186–204, 2014.

- 10 Tremblay, M. M., Shuster, D. L., Spagnolo, M., Renssen, H., and Ribolini, A.: Temperatures recorded by cosmogenic noble gases since the last glacial maximum in the Maritime Alps, Quaternary Research, 91, 829–847, 2019.
- 200 Worona, M. A. and Whitlock, C.: Late Quaternary vegetation and climate history near Little Lake, central Coast Range, Oregon, Geological Society of America Bulletin, 107, 867–876, 1995.